WILTSHIRE POLICE

Road Safety update – Southern Wiltshire Area Board

25 May 2023

Proud to serve and protect our communities

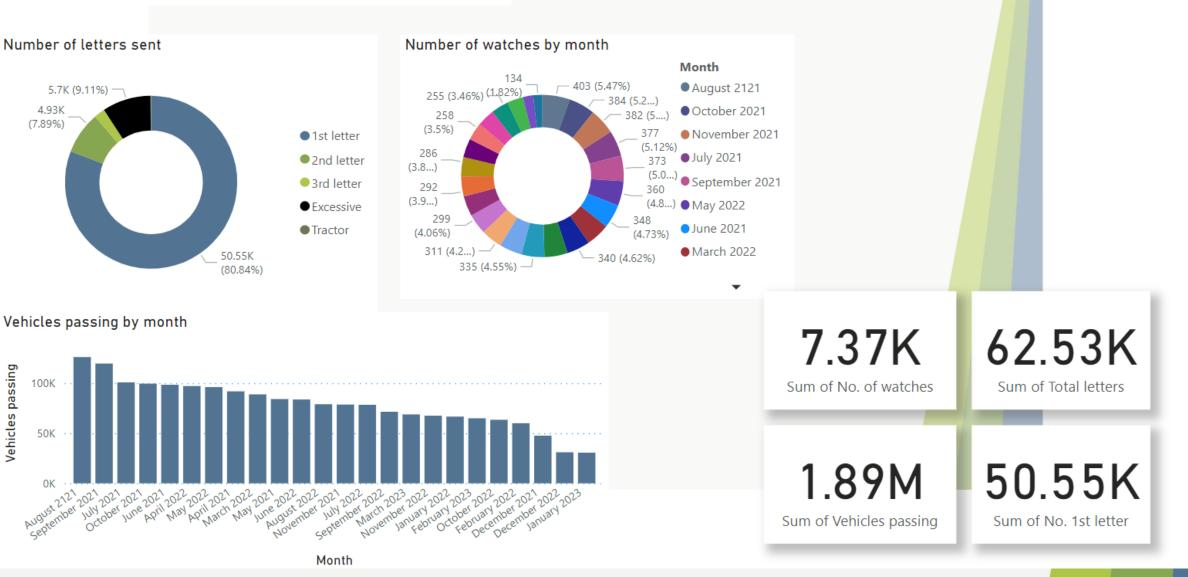
Road Safety Team



CSW briefing dashboard

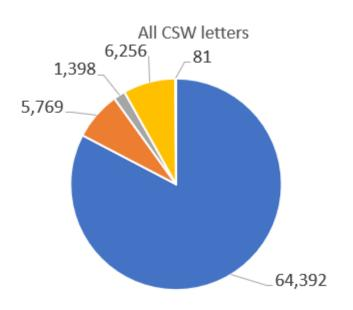
Please use the filters to drill down on the information you wish to see


Data set from April 2021

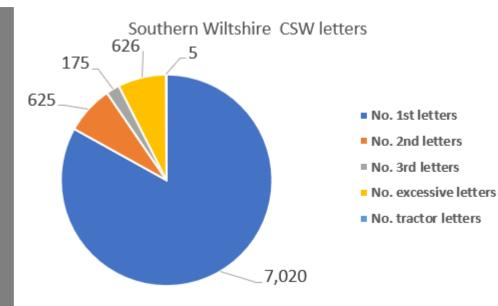


• CSW Southern Wiltshire - Data since July 2020 to 16 May 2023

	Vehicles	No. of	No. 1st	No. 2nd	No. 3rd	No.	No. tractor		No. of	Average
Team	passing	speeders	letter	letter	letter	excessive	letters	Total letters	watches	speeders %
Alderbury	25,061	1895	1,359	185	55	113	0	1,712	168	8.69%
Allington South & Boscombe	93,893	4054	3,198	251	66	164	2	3,681	263	4.40%
Coombe Bissett	54,602	2092	1,315	104	35	242	3	1,699	192	6.62%
Firsdown	1,075	44	27	6	1	0	0	34	8	3.48%
Odstock	9 <i>,</i> 854	145	71	8	3	2	0	84	63	1.18%
Pitton and Farley	42	5	3	0	0	0	0	3	1	7.14%
Redlynch	11,943	895	563	41	8	40	0	652	48	6.24%
Whiteparish	16,904	864	484	30	7	65	0	586	110	4.05%
Grand Total	213,374	9,994	7,020	625	175	626	5	8,451	853	5.56%







• CSW – Southern Wiltshire since October 2020 + 9 since last update

Wiltshire Council

Title	Result	Survey start date 💌	Speed limi	85th percentile
Allington - C81 Pewsey Road	No further action	21/11/2021	40	42.6
Amesbury Main Road	No further action	04/02/2023	30	34.8
Britford - A338 High Road (South of Lower Road)	No further action	04/02/2023	60	52.8
Britford - A338 High Road	Speed education	04/02/2023	30	36.7
Britford - A338 High Road north of Lower Road	Speed education	04/02/2023	30	38.1
Collingbourne Ducis - A346 Lidgershall Road	Speed education	01/02/2022	30	35.9
Farley	Speed education	21/11/2021	30	35.7
Grove Lane Redlynch	No further action	11/06/2022	30	35.87
Kilmington - New road	No further action	11/06/2022	40	44.83
Longhedge - A345	No further action	14/10/2020	40	39.1
Lover - C327 Whiteshoot Hill (East Bound)	No further action	04/02/2023	30	26.1
Lover - Whiteshoot Hill (west bound)	Speed education	04/02/2023	30	39
Old Sarum - A345 Longhendge	No further action	02/11/2020	40	45.5
Pitton	No further action	21/11/2021	30	32.7
Pitton - C321 White Hill East Side of Pitton	No further action	04/02/2023	30	27.1
PittonC321 Whiteway (West side of Pitton)	Speed education	04/02/2023	30	39.4
Redlynch	No further action	23/01/2022	30	33.03
Redlynch	Speed education	11/06/2022	30	35.87
Redlynch - Grove Lane	Speed education	11/06/2022	30	35.87
Redlynch - The Ridge	Speed education	23/01/2022	30	37.78
Salisbury - Ford	Speed education	02/11/2020	30	36.5
Tisbury - Vicarage Road	No further action	02/11/2020	20	23
Winterbourne Gunner - Down Barn Road	No further action	24/01/2022	60	40.32
Woodfalls - B3080 The Ridge	Speed education	23/01/2022	30	37.78
Woodfalls - B3080 The Ridge (South of Lodge Grove)	No further action	23/01/2022	30	33.03

Community Road Safety Officers

CRSO's

Your officer is Lotty Sartin

Charlotte.Sartin@wiltshire.police.uk




Recent events

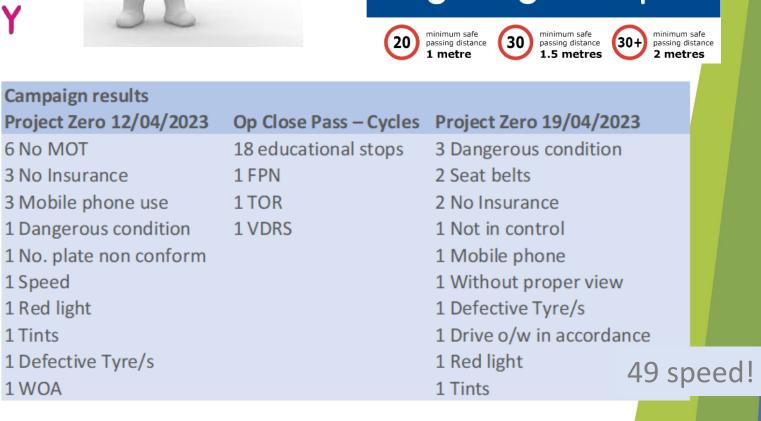
#Project EDWARD

Every Day Without A Road Death

• THE CAR SEAT EXPERTS •

- iosh Accredited in car seat training
- 25/04 Melksham
- 26/04 Salisbury
- 27/04 Swindon





highways

Tier 1 National Roads Partnership Calendar 2022-2023

NPCC

NFCC National Fire Chiefs Counci

Staff

Training

NRPOII

Wider work recently – Op Tramline

Highways England National HGV Cab Project

Police Force	WILTSHIRE
Date of Collection for Vehicle	FRIDAY 14TH APRIL 2023
Date of Return for Vehicle	FRIDAY 21ST APRIL 2023
Number of days vehicle was u	sed
Routes patrolled	M4, between Junctions 14-18 on A & B carriageway

Offences			Interventions			
Mobile Phone	27		Words of Advice	2		
Not in Proper Control	7		Traffic Offence Report	53		
Seat Belt	28		Fixed Penalty Notice	35		
Speed	6		Graduated Fixed Penalty Notice	3		
Prohibited Vehicle O/S Lane	2		GFPN Amount	£750		
Use of M/Way Verge		Summons		3		
No Insurance	2		Section 165 Seizure	2		
Stopping on H/S			VDRS	1		
Driving on H/S	1		HORT/1	1		
Construction & Use	6		PG9	2		
Driver's Hours			Letter / Warning			
Due Care	6		Arrest			
Insecure Load	3		Referral to Traffic Commissioner			
Red Light/ X Offence			NFA			
Drink/Drug Drive			Other			
Crime						
Other	13					
Total	101		Total	102		
HGV			41			
LGV 24						
PSV						
Private Vehicles			29			
Other			1			
Total				96		

Top three offences detected through Operation Tramline are: Image: Constraint of the set of the set



Wilts Specialist Ops @WiltsSpecOps · 21 Apr ···· #RPU ran #OpTramline for 3 days this week, over 100 offences were identified just from this operation including 27 drivers using a mobile phone at the wheel, the most surprising was a HGV driver watching a film on a laptop! #Fatal5

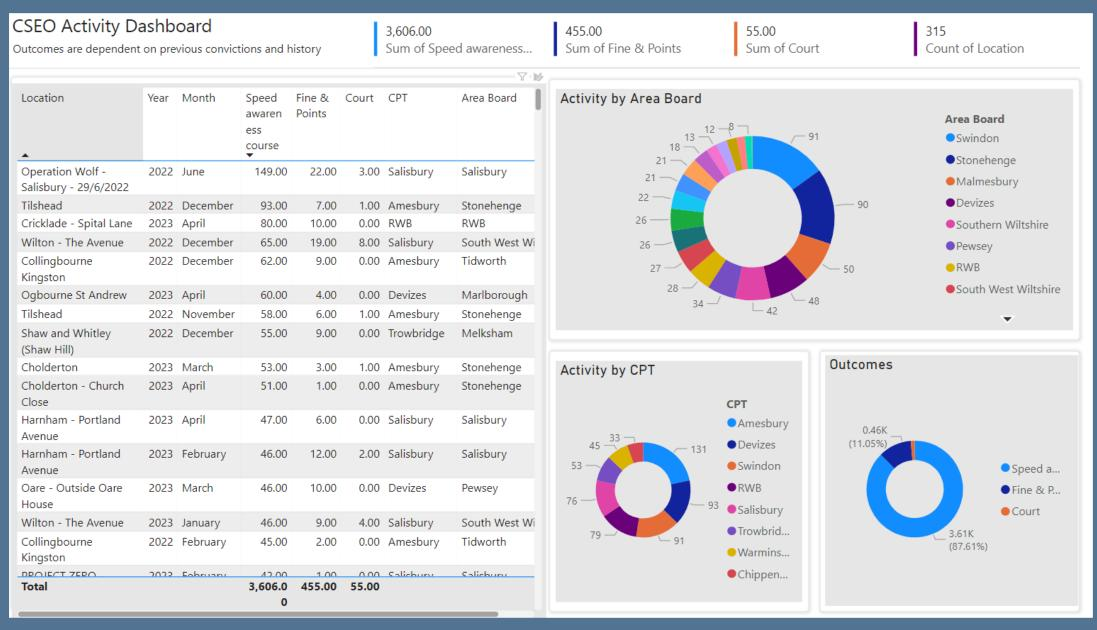


Community Speed Enforcement Officers





• CSEO – Dashboard (17 May 2023 @ 7.30am)



CSEO – Southern Wiltshire Area Board results

